

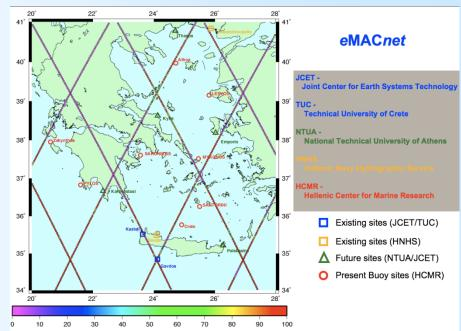


Eastern Mediterranean Altimeter Calibration Network - eMACnet

Project Status Report

Erricos C. Pavlis and the eMACnet Team Joint Center for Earth Systems Technology and NASA Goddard Space Flight Center

epavlis@umbc.edu



Percentage of valid JASON-1 GDR data (1yr statistics)

Ocean Surface Topography Science Team Meeting Nice, France November 10-12, 2008













- Consortium expanded to include three new groups:
 - The National Technical University of Athens (NTUA)
 - The Hellenic Navy Hydrographic Service (HNHS)
 - The Hellenic Center for Marine Research (HCMR)
- New installations ongoing and planned:
 - S. Pelopponese, KARAVOSTASI (NTUA, operational)
 - Back-up float TG at KASTELI (NTUA) Jan. '09
 - East Crete site, TG + GNSS receiver (NTUA) Jan. '09
 - Three more sites in the Aegean in early '09 (NTUA)
- Buoy sites (HCMR+JCET+NTUA):
 - GNSS & OBP addition to 1-2 existing HCMR buoys (2009-





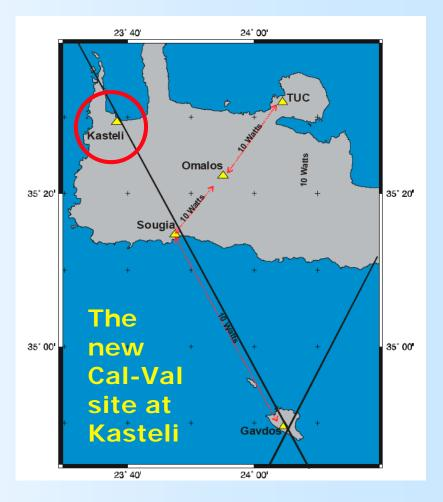






- Operations
 - With the completion of the new port and jetty the main site KARAVE will move in Jan. '09 to final location with GPRS data access
- Installations
 - New site at KASTELI:
 - GPS (Leica GRX1200Pro GG)
 - RADAR TG (VegaPuls61)
 - MET3 (Paroscientific)
 - GPRS data link
 - Float TG (OTT) [Jan. '09]



















4



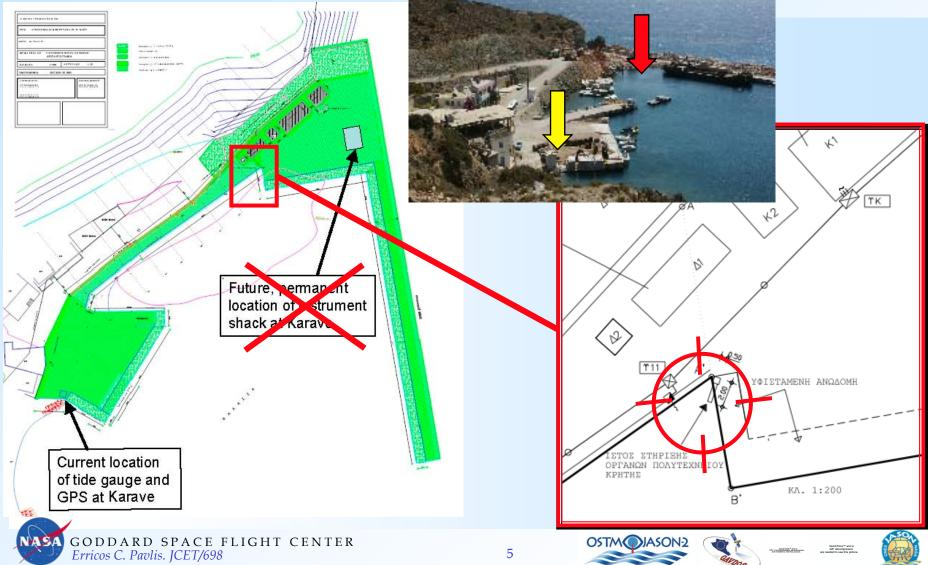


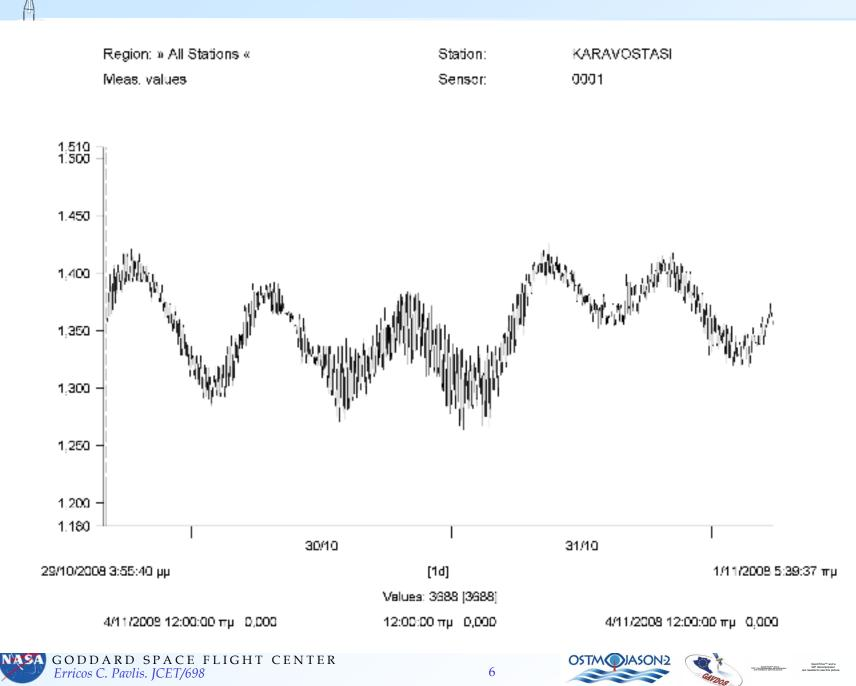


Qualifier," and a GP d Galaction and a galaction of the second to rescaled to second policy. are needed to















Coordinates for GVD5 based on ITRF2005 (1 year of data) ITRF2005 Orbits (GSFC, Luthcke et al.) JMR corrections (Desai model) New Parametric SSB (ITRF2005-compatible)

Revised Gavdos GVD5 Height:21.7805 mPrevious Gavdos GVD5 Height:21.7620 mΔh Correction to previous Bias :-0.0185 mΔh Correction due to TRF change:0.0246 mCorrection due to Seasonal ΔSLA:-0.0080 mΔh due to ΔGDR from v.B to v.C (cycle dependent)

REVISED JASON-1 BIAS:

107.5 ± 8 mm



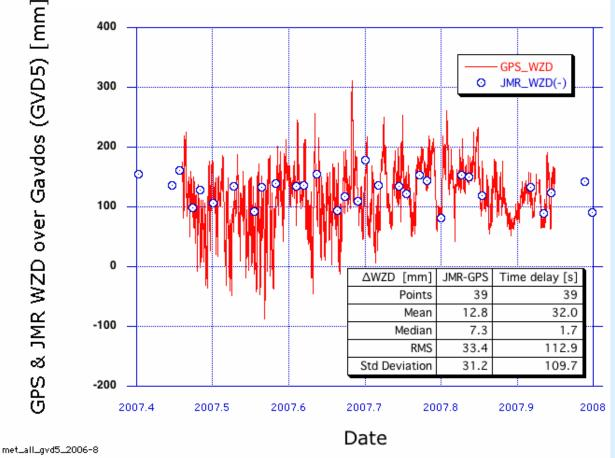








JMR Calibration with Ground GPS



Comparison of GPSderived WZD at GVD5 (30 min averages) with JMR values obtained from GDR-C release.

Comparison point is closest to the GVD5 location.

Time delay provides a measure of how close in time were the two measurements made.



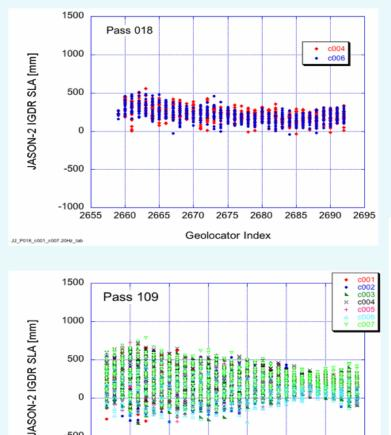






JASON-2 Gavdos Calibration (Cycles 1 - 9)

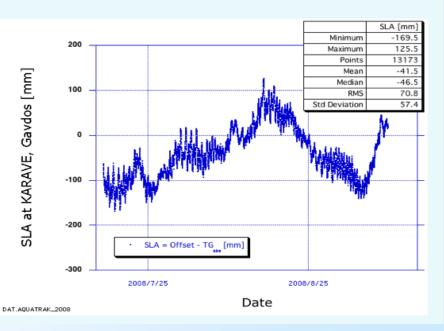




Preliminary Bias Results for JASON-2

Pass 018:	2 cycles	258.0 ± 10	(formal)
Pass 109:	7 cycles	229.6 ± 47	(formal)
Weighted mean of 9:		234.6 ± 16* mm	

* Statistics of mean based on pass 109 only





0

-500

-1000 680

J2_P109_c001_c007.20Hz_tab

685

690

GODDARD SPACE FLIGHT CENTER

695

700

Geolocator Index

705

710

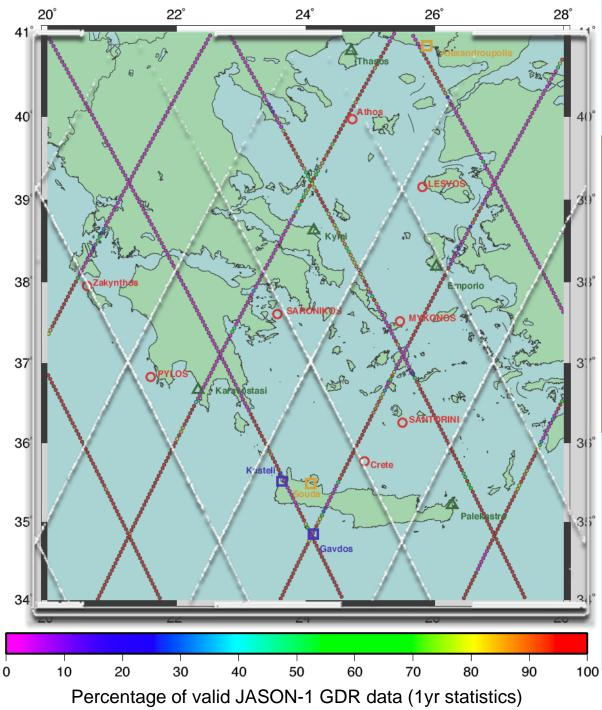
715

9













JCET -Joint Center for Earth Systems Technology TUC -**Technical University of Crete NTUA -National Technical University of Athens** HCMR -**Hellenic Center for Marine Research** Existing sites (JCET/TUC)

- Existing sites (HNHS)
- Future sites (NTUA/JCET)
- Present Buoy sites (HCMR)



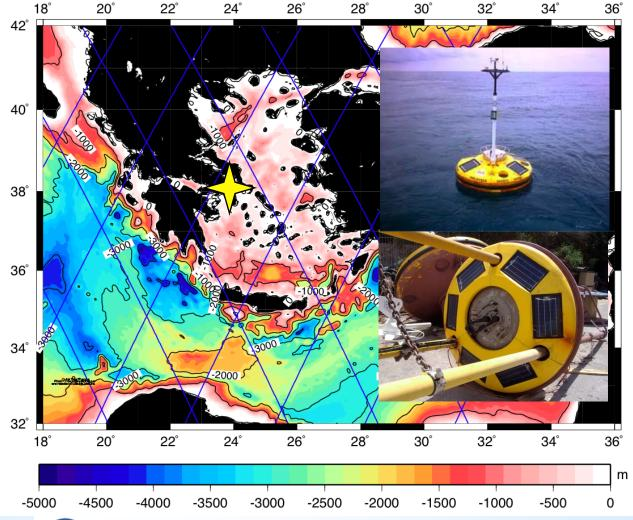






Bathymetry of the Eastern Mediterranean

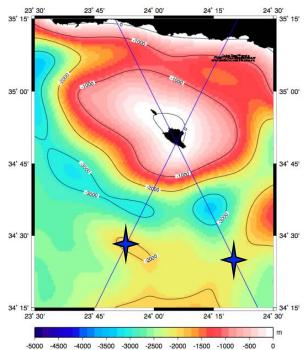




GODDARD SPACE FLIGHT CENTER

Erricos C. Pavlis. JCET/698

Bathymetry around Gavdos



Possible buoy locations +





OSTM(





- Finalize KASTELI installation this year with GPRS link, internet, and EUMETSAT DCP uplink (TG & GPS)
- Relocate KARAVE and enable data collection using GPRS link and internet (TG & GPS)
- Complete installations at THASOS, PALEKASTRO, KYMI and CHIOS by early 2009 (<u>NTUA has all instruments purchased already</u>)
- Complete re-analysis of GPS data with ITRF2005 back to 1997
- Extend the calibration series with the new GDR-C for JASON 1 & 2
- Pursue redeployment of mobile SLR (FTLRS?) at Dionysos satellite tracking station (NTUA) in the next 1-2 years (will cover all tracks!!!)







