#### **ITRF2008 Status**



### Z. Altamimi, IGN-France Presented by F. Lemoine





# Status of technique contributions

• IGS: Submitted Feb12 (2000.0 – 2009.0)

To be extended backward to 1997.0

• IDS: Preliminary solution (1993.0 – 2009.0)

• ILRS: Preliminary solution (1984.0 - 2009.0)

• IVS: Final solution (1980 -2009.0)

submitted April 9

#### New local ties since ITRF2005:

- Tahiti: GPS SLR DORIS

Tsukuba: GPS VLBI

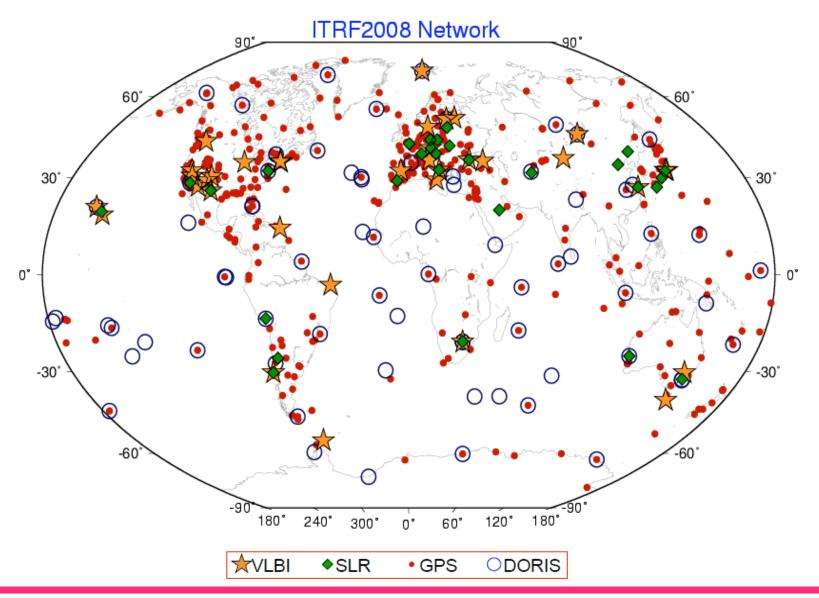
- Herstmonceux: GPS SLR

Medicina: GPS VLBI

Greenbelt: VLBI SLR GPS DORIS

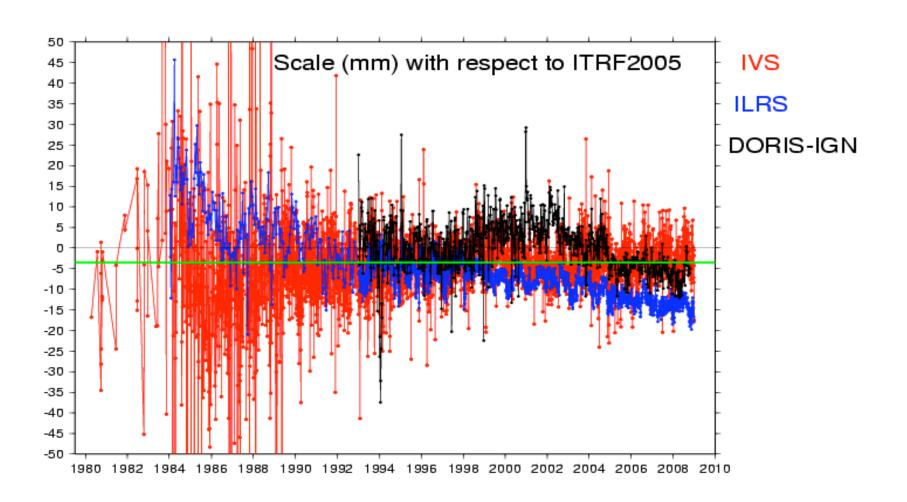


#### ITRF2008 Network: GPS + DORIS + VLBI + SLR



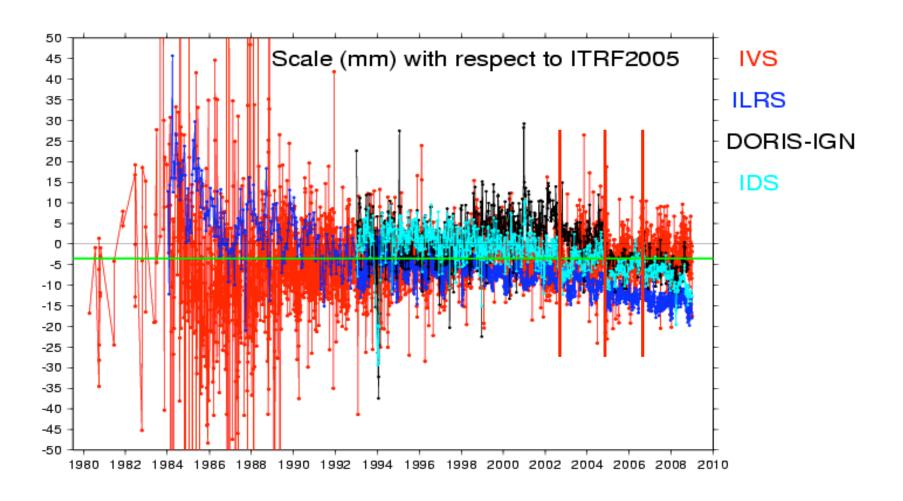


# Scale (mm) with respect to ITRF2005



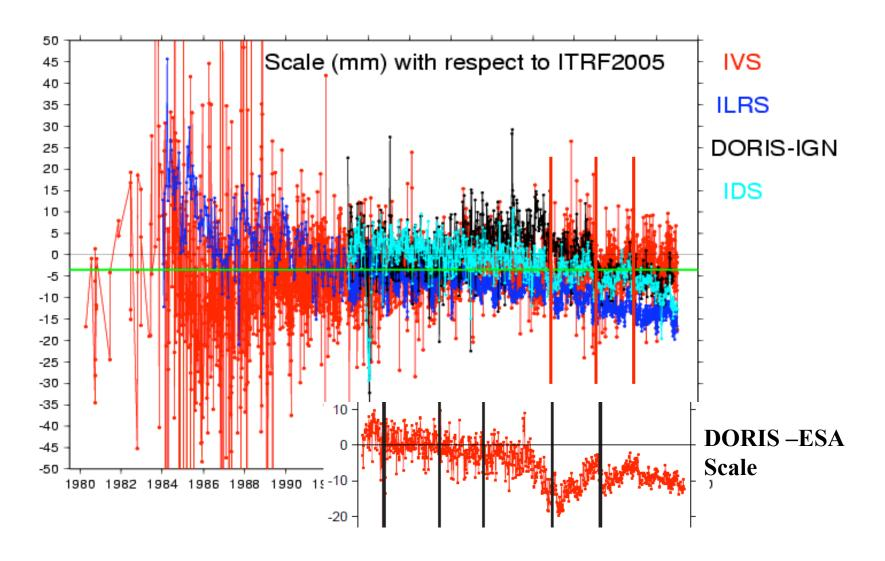


# Scale (mm) with respect to ITRF2005



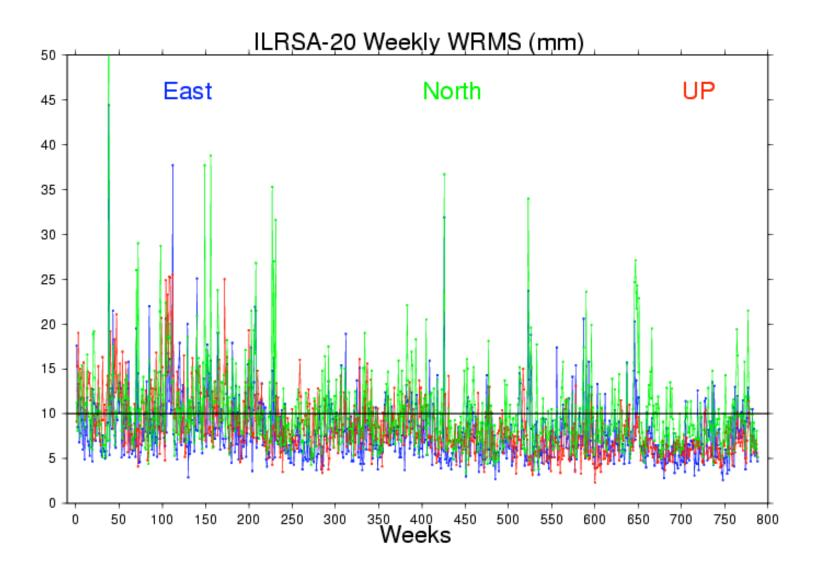


### Scale (mm) with respect to ITRF2005



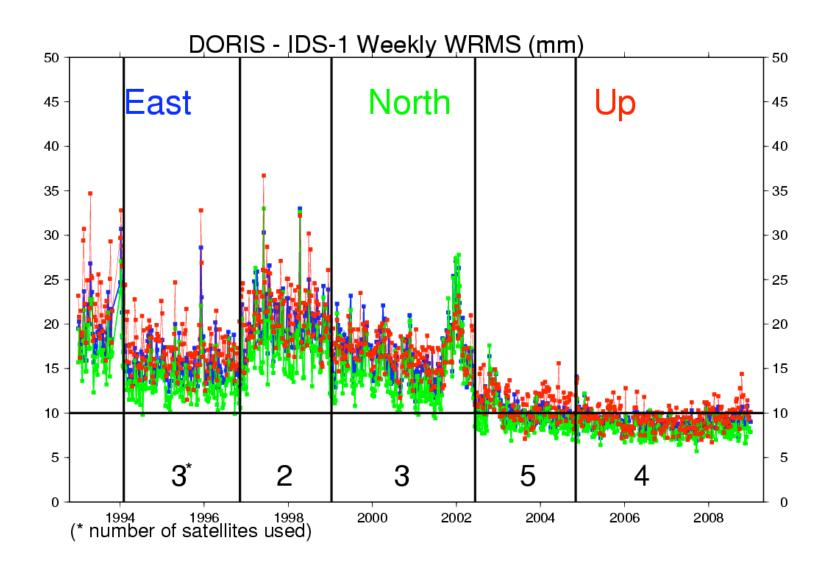


#### **ILRSA-20 WRMS (Preliminary)**



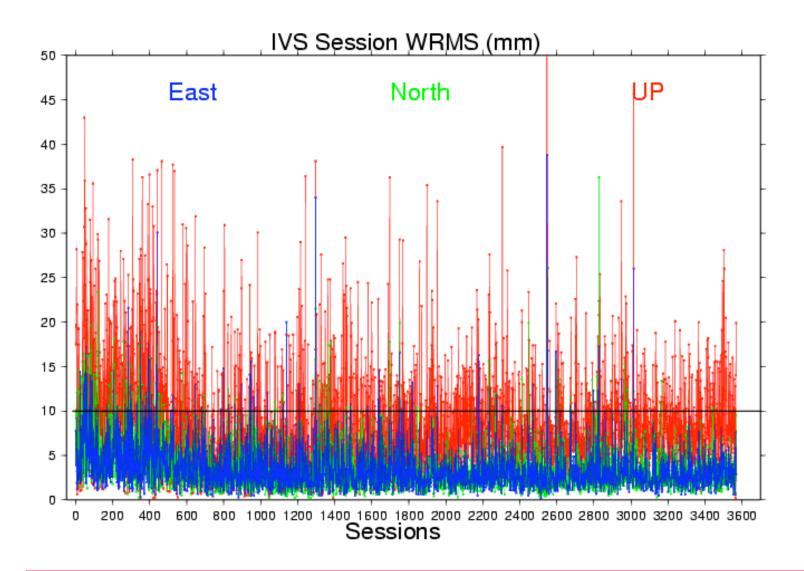


#### **IDS-1 WRMS**





### **IVS WRMS**





### **Concluding remarks**

- Preliminary analysis to be repeated with final official Technique solutions:
  - Origin: likely to be close to ITRF2005
  - Scale: still under investigation, but will be close to ITRF2005
- Significant improvement of all technique reprocessed solutions.
- Final IDS and ILRS solutions expected next week
- ITRF2008 preliminary solution for evaluation probably end of July (?)

