

Ssalto/DUACS: Status on the system upgrades and impact of the altimetry

constellation events

Y Faugere, F.Briol, S Labroue, I Pujol, JF Legeais, G.Dibarboure, N Picot, E. Bronner







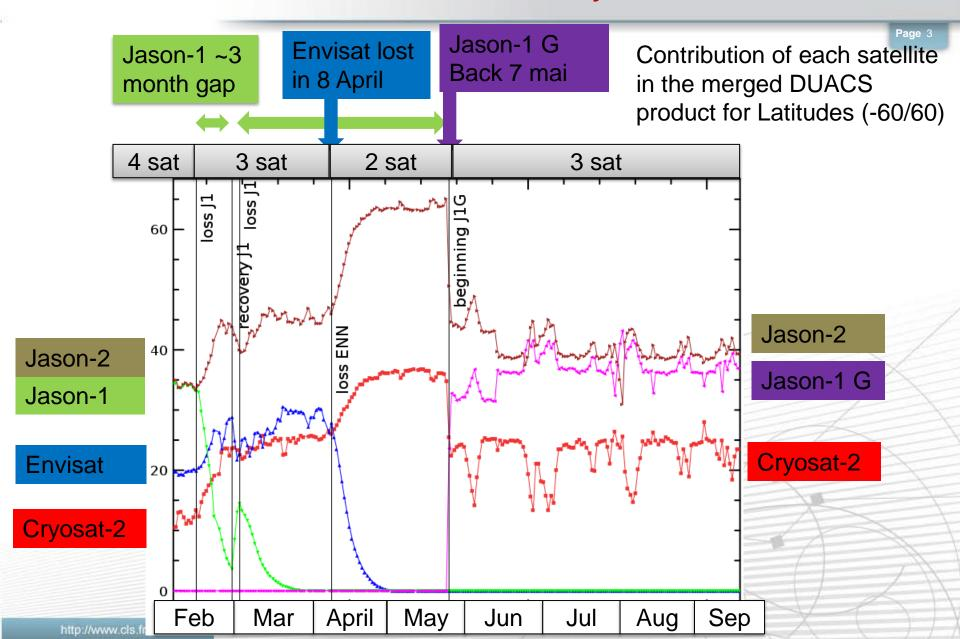
Page 2

 Short status on DUACS NRT system: a lots of event in the altimetry constellation with impacts on DUACS product

Duacs upgrades propositions for 2013



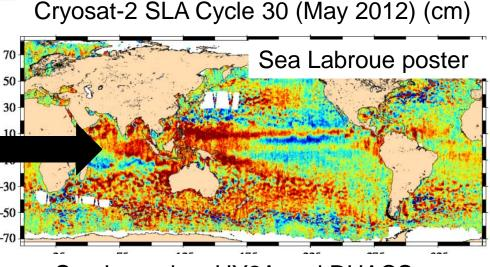
#### Status on DUACS NRT system: the constellation



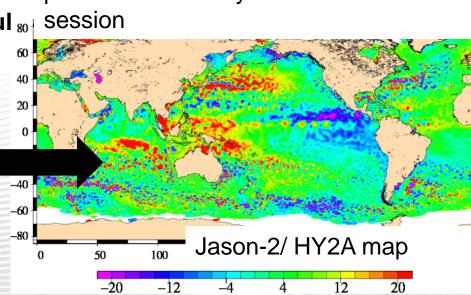


# Status on DUACS NRT system: the constellation

- •We lost the optimal sampling for NRT applications provided by the tandem phase J1+J2
- Cryosat-2 mitigate the lost of Envisat (Integration just in time!) but with a very hig probability to come back to the 2 satellites (J2+C2) situation
- ⇒Operational altimetry is very fragile
- •AltiKa: This mission MUST be successful 80 (launch, operations, data quality)
- •HY2A: Encouraging results. HY2 is a valuable asset that would become critical for DUACS if another altimeter mission dies
- Sentinel-3 is needed!



Sea Legeais « HY2A and DUACS » presentation to day at 18h10 in Calval





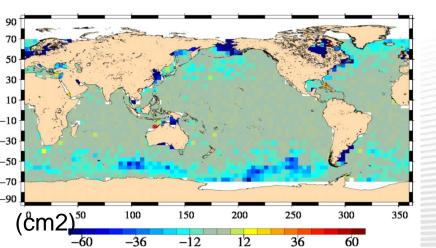
# DUACS upgrades in 2013: RT/NRT system

Page 5

- •RT products on the fly: still an experimental product, Feedbacks are welcome
- •New experimental product for assimilation requested by MyOcean Model as part as the TAPAS initiative (Tailored Altimeter Products for Assimilation Systems) allowing users to adapt the physical content of the product to their need
  - •7km resolution products
  - •Correction (DAC, ...) available in the product to allow users to uncorrect the SLA

#### •A DAC for Real Time products :

- Today: SLA computed using an invert Barometer for the HF atmospheric effects
- •Next year, we will upgrade our system to compute the RT SLA using a DAC correction instead



VAR(SSH-**DAC\_forecast**) – VAR(SSH-I**B\_forecast**) for J2 (C62-103)

More than 20cm2 of variance reduction local See L Carrere presentation in tide/HF session



# DUACS upgrades in 2013: Reprocessing

Page 6

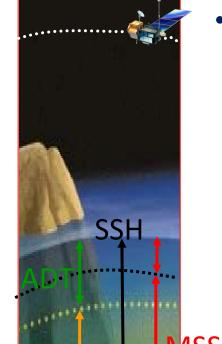
#### Why a complete reprocessing in 2013?

- A 20 year period precise altimetry time series: more than 60 years of cumulated data from 10 sensors
- New GDR ESA & CNES reprocessing: ENVISAT GDR2.1, Jason-2 GDR-D, REAPER...
- New standard available
  - Integration of R&D outputs: CNES SALP, ESA Sea Level CCI
  - FES 2012 ocean tide model, tentative CNES/CLS 2013 MDT
  - Dynamic Atmospheric correction available for the Real time Duacs products
- SSHA referenced over 20 years (1993, 2012) instead of (1993, 1999)
  - → better interannual signals and true oceanic anomalies



# DUACS upgrades in 2013: New reference period

Page 7



The Ssalto/Duacs SL Anomalies products are historically referenced to the 7-year period [1993, 1999].

- As nearly 20 years of altimeter measurements are now available it is of high interest to change the reference period for a longer period which will lead to better interannual signals and true oceanic anomalies
- It is thus proposed to use a [1993, 2012] period.
- What is the impact on users?

Reference

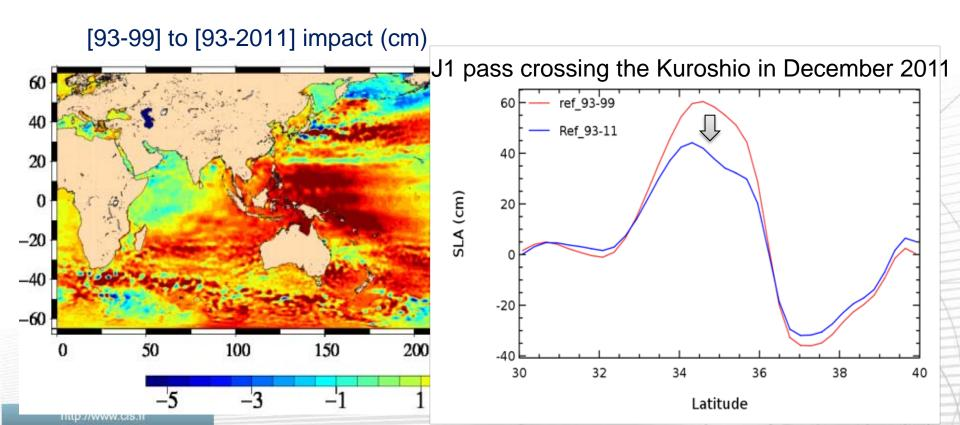
ellipsoid



### DUACS upgrades in 2013: New reference period

Impact on the users:

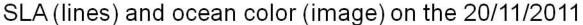
- Page 8
- ✓ Spatial impact on the mean for all SLA along track and gridded products: up to 5cm regional biases
- ✓ No temporal impact, no impact on ADT, no impact on MSL Trends
- But a correction file will be proposed in order to allow the user to stay on the current reference period

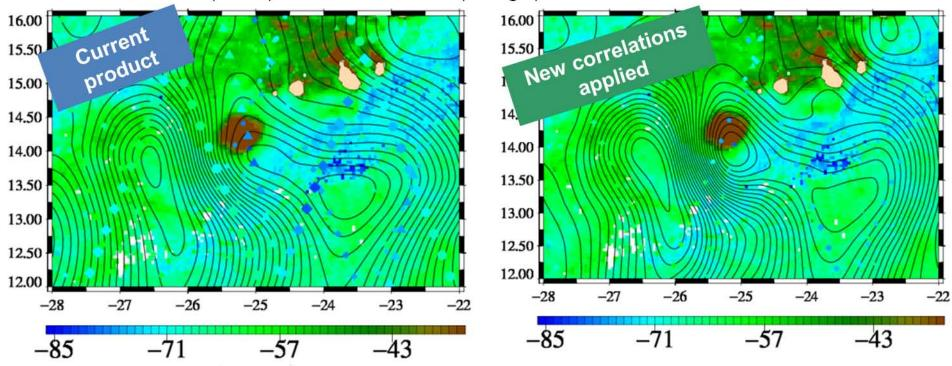




#### DUACS upgrades in 2013: New merging tuning

- New merging parametrization
  - Better continuity between missions
  - New filtering wavelenght for along-track products
  - New correlation scales for gridded products





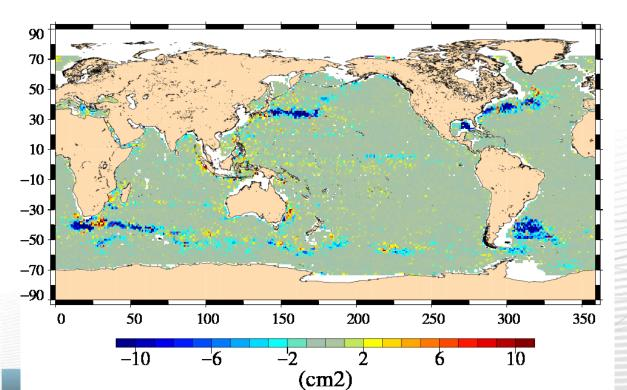


#### DUACS upgrades in 2013: New merging tuning

Page 10

- New merging parametrization
  - Better continuity between missions
  - New filtering wavelenght for along-track data
  - New correlation scales

VAR(GFO – Merged[J1,EN]) – VAR(GFO – Merged[J1,EN])
New Correlations – Old Correlations



→ The new version of the correlation scales improves (in blue) the coherence between the SLA maps and independent along-track data. The variance of the differences is reduced by near 10 cm² In high variability areas.



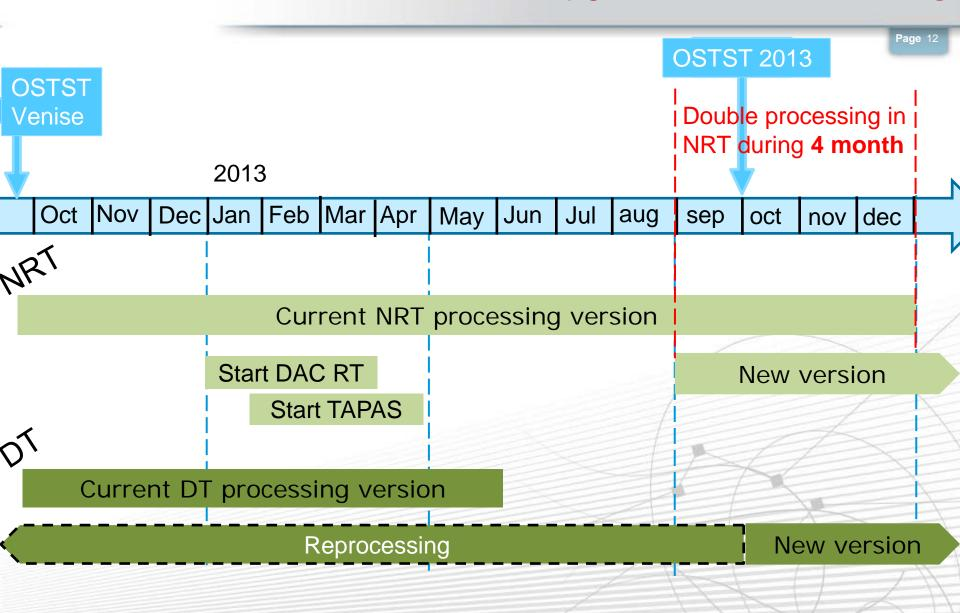
# Data frequency, resolution, format, nomenclature

Page 11

- **Daily DT product?** Experimental so far. What is the added value for the users? Existing results, papers obtained with this dataset?
- MSLA gridded product resolution and projection:
  - Today: product exists at 1/3° Mercator and ¼° regular grids
  - ¼ resolution is more standard among the oceanography community
  - Proposition: stop the 1/3<sup>rd</sup> degree
- Format:
  - Today Netcdf specific Aviso format
  - Proposition to change for a Netcdf CF format
- Naming: several change
  - Aviso FTP to be reorganized
  - Ref / Upd naming to be changed



# DUACS upgrades in 2013: Planning



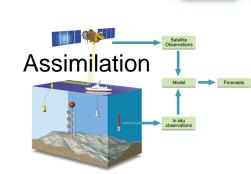



# DUACS upgrades in 2013: In summary


# In 2013 several upgrades to improve DUACS Sea Level product quality for the various applications

- DAC correction for DUACS RT SLA
- Change of the reference period
- Improved standards and merging parameterization
- Changes in product catalogue / resolution proposed
- New nomenclature and format
- a complete reprocessing taking into account these changes

Any feedbacks, any propositions? aviso@oceanobs.com

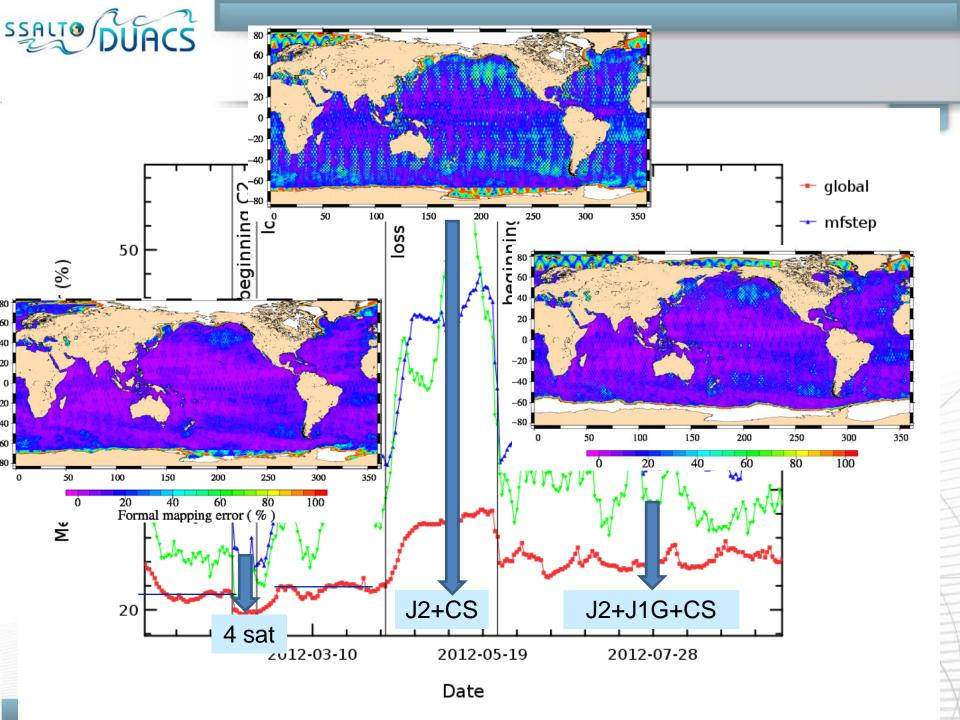










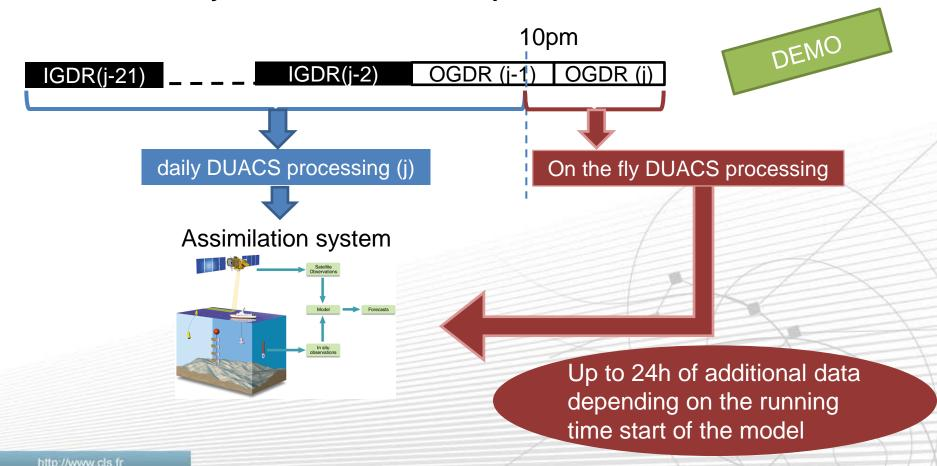




#### "On the fly" experimental product

Page 16

- •Since september 2012 experimental product on the fly RT product based on the last (<24h) OGDR product
- •These products are potentially vey useful for operational assimilation system
- •Please send us your Feedback on these products !!





#### Duacs Regional products

Page 17

